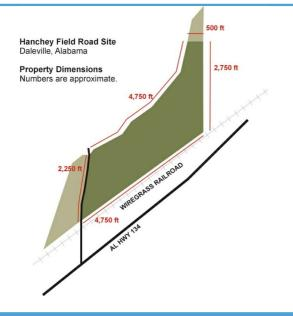
AVAILABLE RAIL SERVED SITE

HANCHEY FIELD ROAD SITE HWY 134, DALEVILLE, DALE, AL,



Description

Adjacent to Ft. Rucker . 8 inch gas main at 1800 feet

Comments

Sale / Lease

For Sale:YesSale Price:\$ 5,000.00 per acrePricing Information:

Utilities

Electric Provider:	Pea River Electric Co-op
Electric Provider 2:	
Natural Gas Provider:	SE Alabama Gas District
Natural Gas Size of Main:	2"
Water Provider:	Daleville Water Works
Water Size of Main:	
Telecommunications Provider:	CenturyLink
Fiber Available:	

Zoning

Zoning: None

DSL Available:

Sewer Provider:

Sewer Size of Main:

Port

Nearest Port: Dock Distance:

ments

Property Details

31.324500 Latitude: -85.654800 Longitude: Total Acreage: 253 Acre(s) Available Acres: 253 Acre(s) Largest Tract Available: 203 Acre(s) Smallest Tract Available: Acre(s) Expandable: No Wetlands: Phase 1 Audit Done: No

Interstate/Highway

Interstate: To Interstate (miles): Interstate #2: To Interstate #2 (miles): Highway: To Highway (miles): State Highway: To State Highway (miles):

Rail

Carrier: Wiregrass Central Rail 1 Track Status: Rail 2 Track Status:



Advantage Alabama

6 Interstates converge in Alabama
All Communities within 2 hours of a commercial airport
92 Public-use airports

5

Class 1 railroads and multiple short line railroads

Deep water port on the Gulf of Mexico

One of the longest inland waterway systems

Right-To-Work state

.



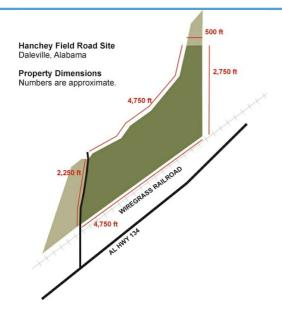
For more information, please contact:

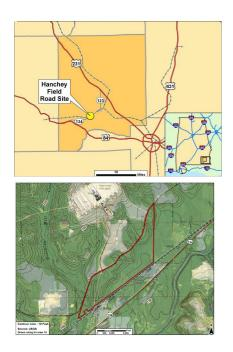
Ozark-Dale County Economic Development Corporation Holle Smith (334) 443-2000 hsmith@odedc.com

Economic Development Partnership of Alabama 1320 1st Avenue South Birmingham, AL 35233 Greg Blalock Project Director P 205.943.4700 gblalock@edpa.org https://www.edpa.org

AVAILABLE RAIL SERVED SITE

HANCHEY FIELD ROAD SITE HWY 134, DALEVILLE, DALE, AL,







Advantage Alabama Interstates converge in 6 Alabama Communities within 2 hours of a commercial airport Public-use airports 92 Class 1 railroads and 5 multiple short line railroads Deep water port on the Gulf of Mexico One of the longest inland waterway systems **Right-To-Work state**



For more information, please contact:

Ozark-Dale County Economic Development Corporation Holle Smith (334) 443-2000 hsmith@odedc.com

Economic Development Partnership of Alabama 1320 1st Avenue South Birmingham, AL 35233 Greg Blalock Project Director P 205.943.4700 gblalock@edpa.org https://www.edpa.org